

Nieras, New Ice Routes

Sweden, Stora Sjöfallet National Park


During a week in March 2021 in Laponia (the Swedish part of Sápmi or Lapland), Johan Lindfors and I had great ice conditions and were able to put up five routes on Nieras (1,424m), one of the beautiful peaks of Stora Sjo fallet National Park. With a convenient place to sleep and eat at Stora Sjo fallet Mountain Lodge, we explored the southeast and northeast faces of Nieras, which turned out to hold lots of potential for new lines.

Our first route was on the southeast side, where we hoped we'd be somewhat protected from the strong storm winds blowing at the start of our visit—which it turned out to be, as long as you didn't object to the spindrift pouring down the route. We took a full day to climb a quite interesting three-pitch WI5+ line. In the following days, we climbed on the northeast face, putting up three more routes, from four to six pitches, with climbing up to WI6. Then we had to return to the southeast side for a thin, steep line of ice that looked just amazingly good: Den Tunna Bla Linjen (4 pitches, WI6), with technical ice formations over very steep rock. Starting in beautiful blue-sky weather, we finished in beautiful spindrift and full-on storm, again!


In March 2022, Johan and I returned to Stora Sjo fallet and climbed another new route on Nieras' northeast face, called Nattsudd: a major line with seven pitches and WI6 M4 climbing. Stora Sjo fallet is reached from the road between Ga llivare and Jokkmokk. This area was the site of massive hydroelectric development, which drowned many traditional Sámi villages and changed the environment in many ways. It also provided a good road into these mountains, making it possible to access the ice climbs. The winter season is very long, usually from October/November until May.

Krister Jonsson, Sweden


Images



The line of Den Tunna Blå Linjen.



The line of Nattsudd (7 pitches, WI6 M4).



Steep ice on Nattsud (7 pitches, WI6 M4), one of several new routes on the northeast face of Nieras.




Map of Nieras, showing the location of the southeast and northeast faces.



New routes on the northeast side of Nieras.



The line of Ninjo on Nieras.



The line of Norrlands Guld on Nieras.

Article Details

Author	Krister Jonsson
Publication	AAJ
Volume	64
Issue	96
Page	235
Copyright Date	2022
Article Type	Climbs and expeditions