

Rajuntay, Northeast Face; Rajuntay Norte, Northeast Couloir

Peru. Cordillera Central

The Cordillera de la Viuda is a subrange of the Cordillera Central (see Alpine Journal 2000 for more details about the area). With many 5,000m peaks and moderate climbing, it is an interesting place for exploration and climbing. The highest summit is Rajuntay (5,477m), a beautiful, technical mountain.

On May 1, Steve Meder (France/Peru) and his Peruvian porters Antonio and Jorge Chinchay ascended the Quebrada Uco beneath the slopes of Nevado Uco, at the head of the Rímac river. They camped at 4,930m below the unclimbed northeast face of Rajuntay.


The next day, with doubtful weather, Meder began climbing alone up the northeast face in the early morning. Near the bottom, at a 5m vertical rock and ice step, he left a piton for his descent. He then continued up steep, rocky terrain to reach a 45° snow couloir. Eventually, he traversed right and ascended another $40-50^{\circ}$ snow slope. This brought him to a short rock ridge and the summit. He describes this route as being much easier than the peak's technical west ridge, which he attempted the year prior.

On May 3, Meder attempted an independent, unclimbed summit located along Rajuntay's north ridge called Rajuntay Norte (ca 5,400m, a.k.a. Pequeño Rajuntay). He ascended a 45–55° couloir comprised of hard ice, a feature he had seen from a prior ascent of Nevado Uco. Around 5,350m, he self-belayed up a steeper section (60° M3) to reach a ridge and what he thought was the summit. However, after later studying the photos, he came to believe another top was higher and he made a plan to return.


In early June, Meder was joined once more by Antonio and Jorge Chinchay for a return to Rajuntay Norte. On June 5, he scouted the route and snow conditions, and the next day he began his climb alone at 5 a.m. and reached the true summit four and a half hours later. The route up the northeast couloir is 350m, D 70° M3.

- Marcelo Scanu, Argentina


Images




(Left) The May 2018 route on the northeast face of Rajuntay (5,477m). (Right) The June 2018 northeast couloir route (350m, D 70° M3) on Rajuntay Norte (ca 5,400m) Steve Meder



The solo new route on the northeast face of Rajuntay (5,477m) climbed in May 2018.



The view from Rajuntay Norte (ca 5,400m) toward the 5,477m main summit.



Steve Meder on the summit of Rajuntay Norte (ca 5,400m), with Rajuntay behind.



A zoomed-out view of the northeast couloir route (350m, D 70° M3) on Rajuntay Norte (ca 5,400m).



A detailed photo-topo of the northeast couloir route (350m, D 70° M3) on Rajuntay Norte (ca 5,400m).

Article Details

Author	Marcelo Scanu
Publication	AAJ
Volume	63
Issue	91
Page	0
Copyright Date	2019
Article Type	Climbs and expeditions